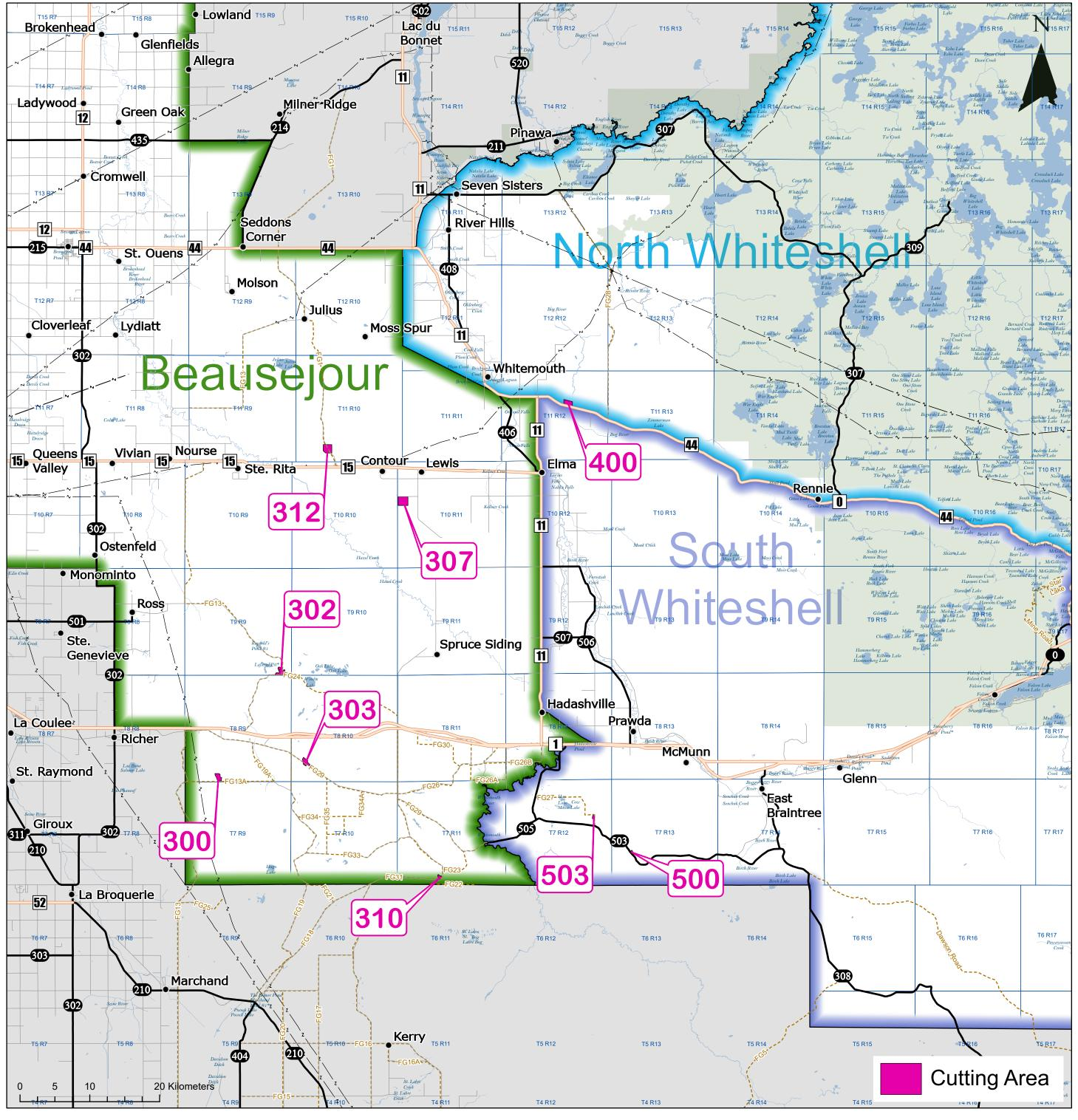
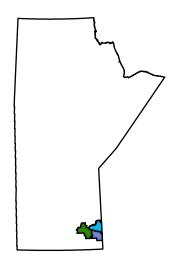
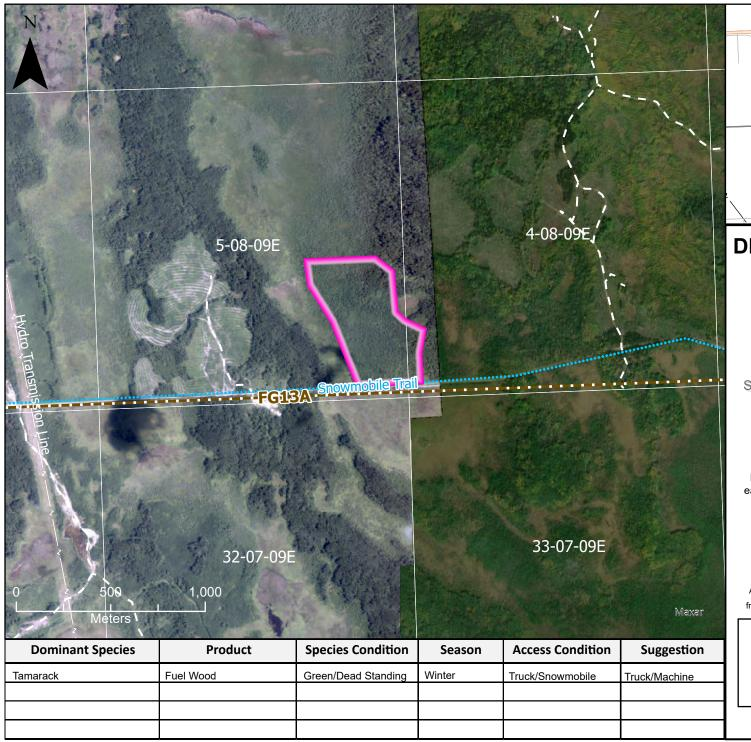
## BEAUSEJOUR & WHITESHELL

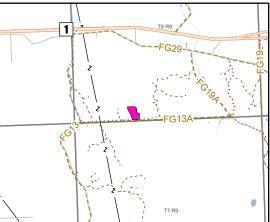
## DESIGNATED CUTTING AREAS





DISTRICT	DCA ID	PRODUCT  (FW = Fuelwood, PR = Post & Rail, XMAS = Christmas Trees/Boughs)	SEASON	ACCESS CONDITION	SUGGESTION	SEC-TWP-RGE
Beausejour	300	Tamarack (FW)	Winter	Good	Truck/Machine	5-08-09E
	302	Poplar, White Spruce, Balsam Fir, Black Poplar (FW)	All	Good	Truck/Machine	1-09-09E
	303	Jack Pine, Poplar, Black Spruce (FW)	All	Good	Truck	7-08-10E
	307	Jack Pine, Poplar, White Spruce, Tamarack (FW)	All	Good	Truck/Machine	19-10-11E
	310	Jack Pine (FW)	All	Good	Truck/Machine	4-07-11E
	312	Poplar, Black Spruce, Balsam Fir, Tamarack (FW)	All	Good	Truck	5-11-10E
North Whiteshell	400	Black Spruce, Tamarack, Poplar, Birch (FW)	Winter	Fair	Machine	27-11-12E
South Whiteshell	500	Jack Pine, Poplar, White Spruce (FW)	All	Good	Truck/Machine	8-07-13E
	503	Jack Pine (FW)	Summer	Good	Truck/Machine	23-07-12E





Beausejour

- FMU 24 -

Sec 5 - Twp 8 - Rge 9E



## Location:

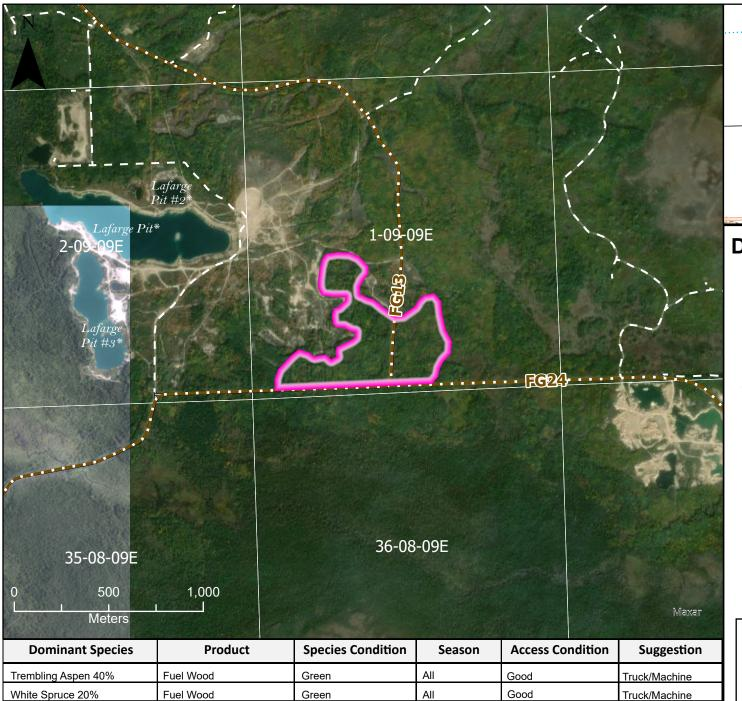
From jct of TransCanada Hwy & Hwy 302 travel east on TransCanada Hwy for 7.2 km to Fireguard 13. Travel south for 5 km to Fireguard 13A.

Travel east for 2.7 km.

## **General Instructions:**

Any species (excluding Elm), green or dry, can be removed from the harvest areas. White Birch has a maximum harvest

INFO: Do not leave debris on road/trail.



Green

Good

ΑII

All

Good

Good

Truck/Machine

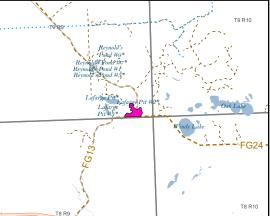
Truck/Machine

Balsam Fir 20%

Black Poplar 10%

Fuel Wood

Fuel Wood



## CUTTING AREA

Beausejour

- FMU 24 -

Sec 1 - Twp 9 - Rge 9E



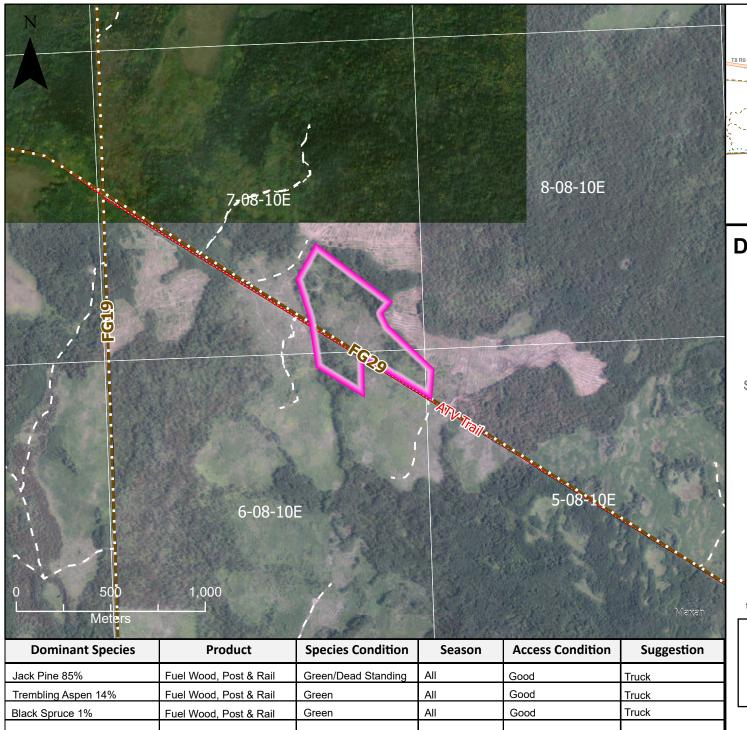
## Location:

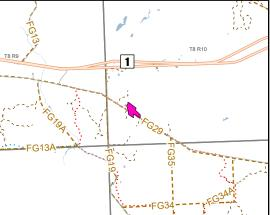
From jct of TransCanada Hwy & Hwy 302 travel east on TransCanada Hwy for 12.1 km to Fireguard 13. Travel north for 5.5 km.

## **General Instructions:**

Any species (excluding Elm), green or dry, can be removed from the harvest areas. White Birch has a maximum harvest

INFO: Do not leave debris on road/trail.





Beausejour

- FMU 24 -

Sec 7 - Twp 8 - Rge 10E



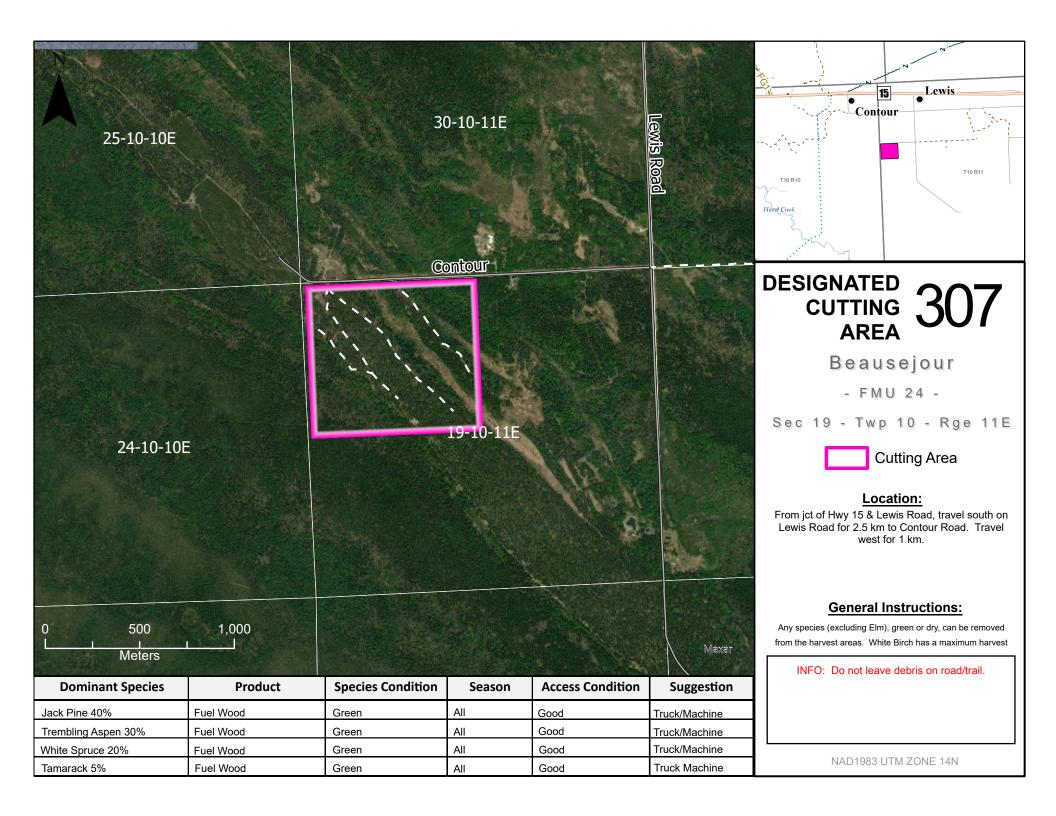
## Location:

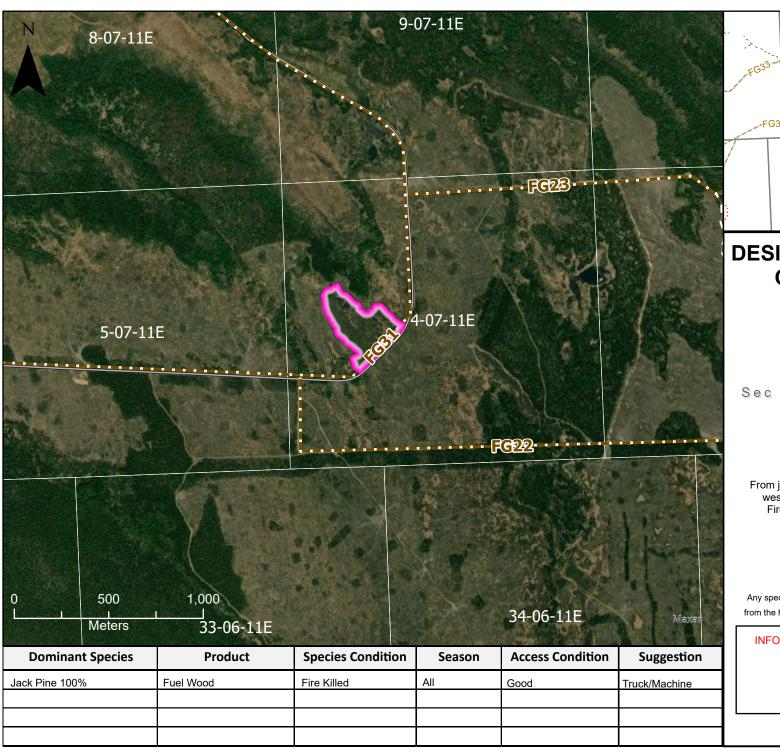
From jct of TransCanada Hwy & Hwy 11 travel west on TransCanada Hwy for 24.5 km to Fireguard 19. Travel south for 1.6 km to Fireguard 29. Travel east for 1 km.

## **General Instructions:**

Any species (excluding Elm), green or dry, can be removed from the harvest areas. White Birch has a maximum harvest

INFO: Do not leave debris on road/trail.







Beausejour

- FMU 24 -

Sec 4 - Twp 7 - Rge 11E



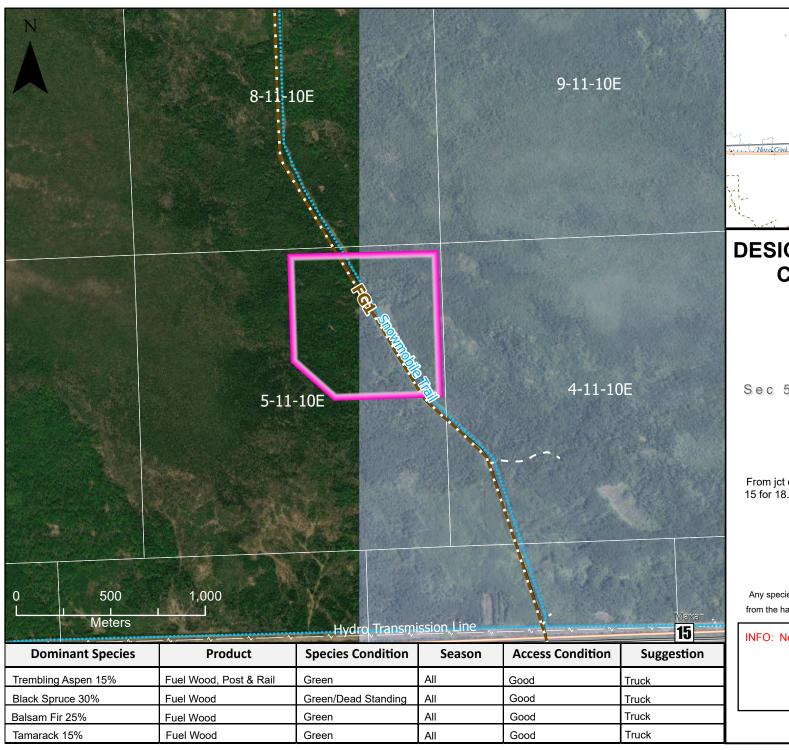
## **Location:**

From jct of TransCanada Hwy & Hwy 11, travel west on TransCanada Hwy for 13.6 km to Fireguard 31. Travel south for 15.5 km.

## **General Instructions:**

Any species (excluding Elm), green or dry, can be removed from the harvest areas. White Birch has a maximum harvest

INFO: Do not park on road, do not put/leave debris on road.



# DESIGNATED CUTTING AREA

Beausejour

Contour

- FMU 24 -

Sec 5 - Twp 11 - Rge 10E



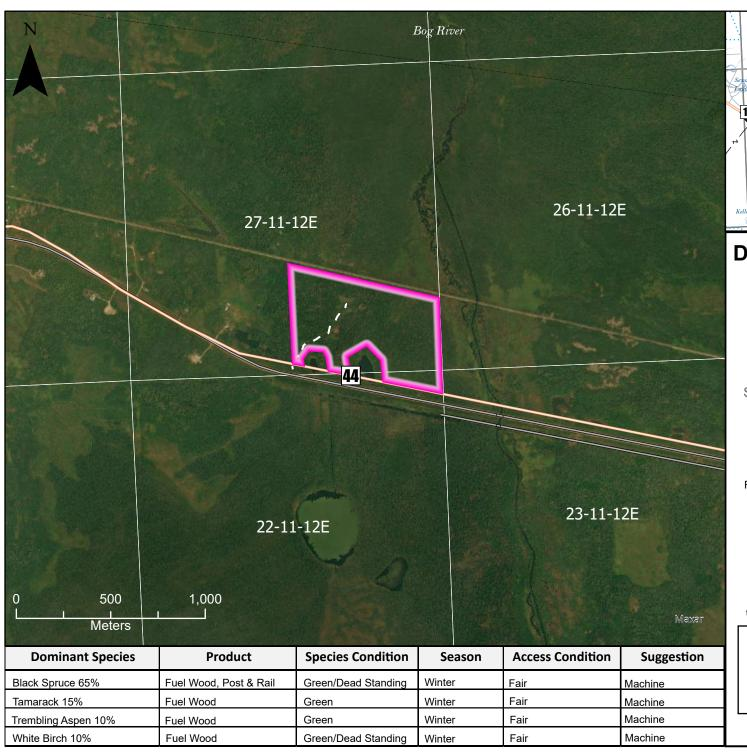
## Location:

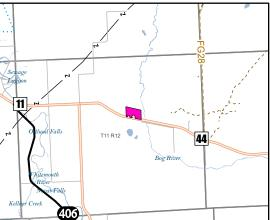
From jct of Hwy 11 & Hwy 15, travel west on Hwy 15 for 18.8 km to Fireguard 1. Travel north for 1.5 km.

## **General Instructions:**

Any species (excluding Elm), green or dry, can be removed from the harvest areas. White Birch has a maximum harvest

INFO: No harvesting in SW corner. Do not leave debris on road/trail.





North Whiteshell

- FMU 24 -

Sec 27 - Twp 11 - Rge 12E



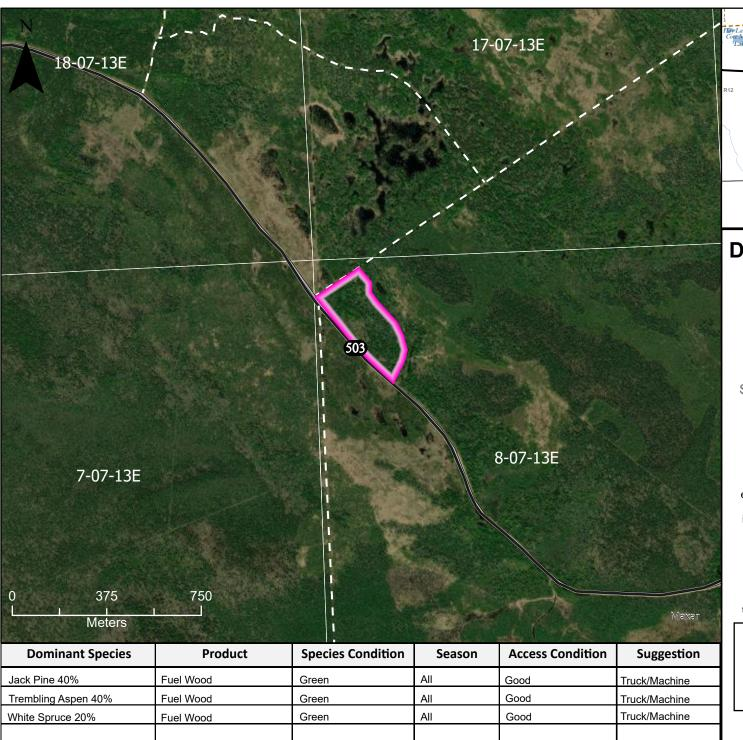
## Location:

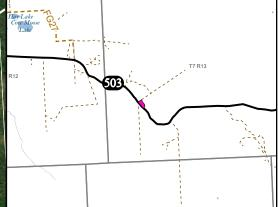
From jct of Hwy 11 & Hwy 44 (Elma turnoff), travel east on Hwy 44 for 2.6 km.

## **General Instructions:**

Any species (excluding Elm), green or dry, can be removed from the harvest areas. White Birch has a maximum harvest

INFO: Stay on south side of railroad tracks





South Whiteshell

- FMU 24 -

Sec 8 - Twp 7 - Rge 13E



## Location:

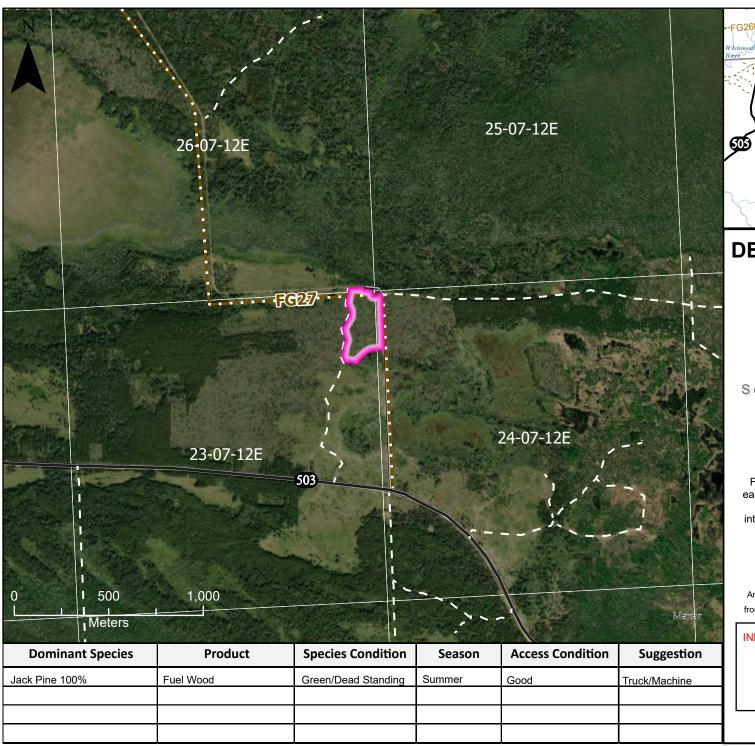
From jct of TransCanada Hwy & Hwy 11, travel east on TransCanada Hwy for 2.1 km to Hwy 503.

Travel south on Hwy 503 for 8.8 km to intersection of Hwy 505. Travel East on Hwy 503 for 9.8 km.

## **General Instructions:**

Any species (excluding Elm), green or dry, can be removed from the harvest areas. White Birch has a maximum harvest

INFO: Do not leave debris on road/trail.





South Whiteshell

- FMU 24 -

Sec 23 - Twp 7 - Rge 12E



## Location:

From jct of TransCanada Hwy & Hwy 11, travel east on TransCanada Hwy for 2.1 km to Hwy 503. Travel south on Hwy 503 for 8.8 km to intersection of Hwy 505. Travel East on Hwy 503 for 5.5 km. North on Trail 800m.

## **General Instructions:**

Any species (excluding Elm), green or dry, can be removed from the harvest areas. White Birch has a maximum harvest

INFO: No in block access maintained. West side ONLY.